





Woodland Creation "Hill of Blackroads"

John Mackie (FCS) Neil Crookston (Scottish Woodlands Ltd) David Hay MICFor (FCS)

20th March 2018





The Client/Applicant:

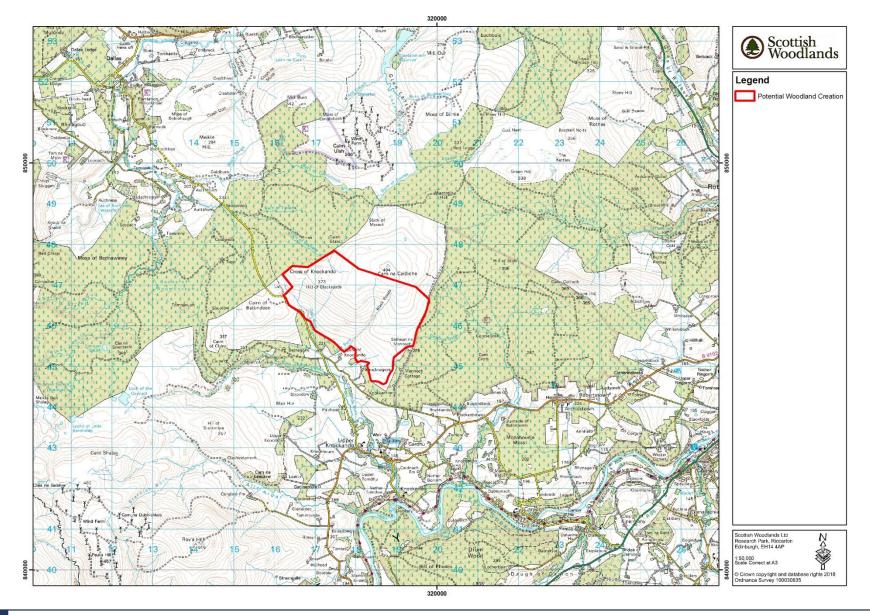
- Mixed Upland Estate 6,025 ha
- Woodland 2,350ha (39%)
- Farming Interest Tenants, mixed livestock & arable.
- Sporting (Grouse, pheasants, stalking and fishing) Keepers (Permanent 4) (Part-time 2)



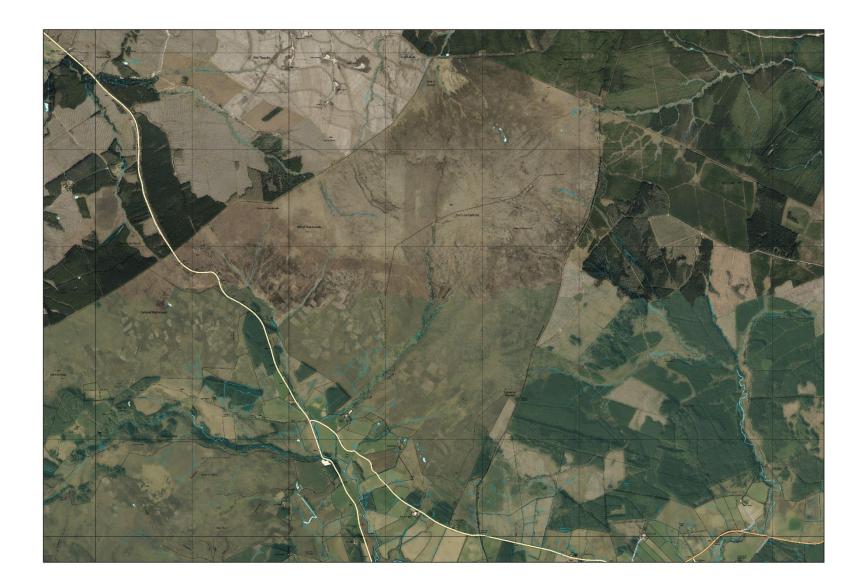
- Integrated Land Management.
 - Smart land ownership diversifying the estates portfolio
- Maximise long-term productivity of SDLFA.
 - As a result securing long-term employment in the fragile rural economy
- Create and enhance ecological benefits.
- Provide a short term income benefit.
- Secure and enhance water catchment integrity.



Location Map – Indicative Proposal











Looking from the South west A rolling landscape capable of absorbing a large scale woodland creation.

The NE of the proposal has elements of native natural regeneration demonstrating potential for site.





Site Characteristics





Scottish Woodlands Data gathering, co-ordinating stakeholer engagement, ground truthing of non specialist issues, commissioner of specialised surveys and ultimately the scheme architect.

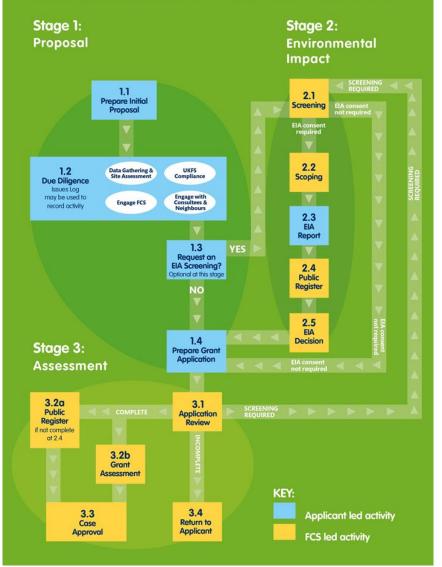


Facilitator, impartial advisor, arbiter, regulator and assessor.



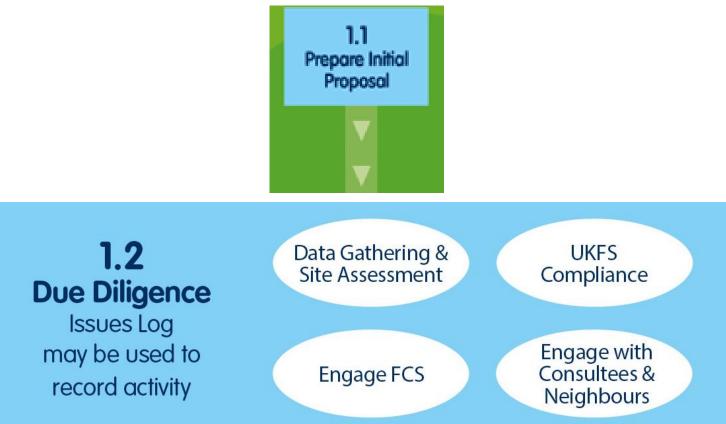
Application Process

Woodland Creation Application Process





• This is an iterative process (stress in ad nauseam)





26th February 2015 - Initial client discussions

1.1 Prepare Initial Proposal

Land available >600ha





1.2 Due Diligence

Stage 1: Proposal

Step 1.2 Due Diligence

- Engage FCS
- Engage with consultees and neighbours
- UKFS compliance
- Data gathering & site assessment

Woodland Creation Application Process





1.2 Due Diligence EARLY ENGAGEMENT

9th June, 2015

FCS Support/ Site Visit

On site discussion