

Operational Plans – UKFS Compliance in Practice

Chris Sorensen MICFor

Woodland Officer South West Area Forest Services

Julian Ohlsen MICFor

District Manager Southern England Tilhill Forestry



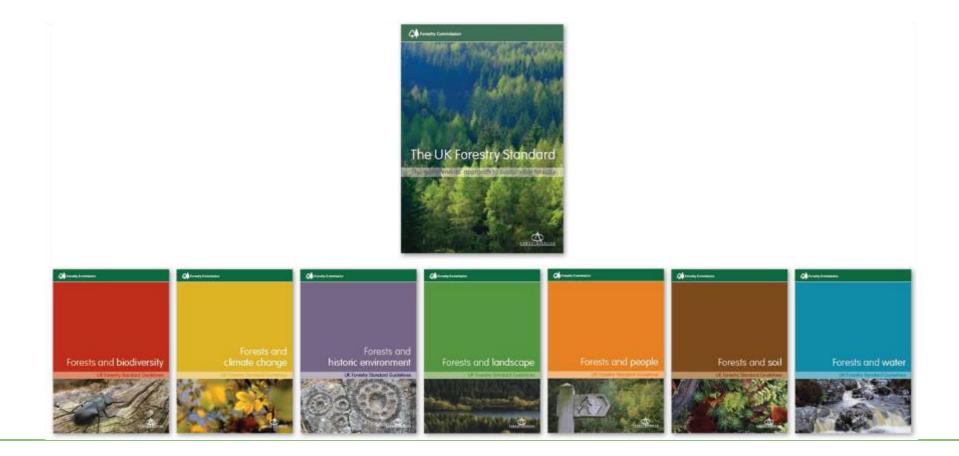
FC approved woodland plan







UK Forestry Standard





Forestry agent / owner	Forestry Commission field team
Produce a UKFS compliant Woodland Management Plan	Review and approve UKFS compliant WMP
	Grant associated Felling Licence
Implement & manage forestry operations	
Deliver restorative actions e.g. restocking	Inspect restocking after felling operations
Ensure UKFS compliance across all operations	



Compliance in practice

- Selecting appropriate contractor
- Planning, Site risk assessment & Pre commencement
- Commencement & supervision (monitoring)
- Site hand over & restoration
- Restocking
- Summary

Selecting appropriate contractor



- Successful tender or agreement of rates/work with an approved contractor
- Training & competence assessment Manager to confirm if:

Relevant competencies & certificates – FISA

Approved as suitably trained & competent to carry out work with regard to management of H&S, Environment & quality

• Contractor monitoring & records Evidence of compliance

Confirm works are completed to satisfaction and with appropriate documentation completed &



This is to certify that

Nos sasses(fully completed training and assessment in the following subject for the purpose of Heath and softery or work (first Aid) regulations 1003

Emergency First Aid at Work +F

Date achieved 21 October 2015

This configurate is would for 3 years from the above data It is advised by the MSII that refrester training is carried out anowally during this period

HSE Approved Instructor

Cartificate No 21101501



NPTC Level 2 Certificate of Competence in Forest Machine Operations

Acceditation Humaer 100/1927/2 Awarded To

Having achieved the following units

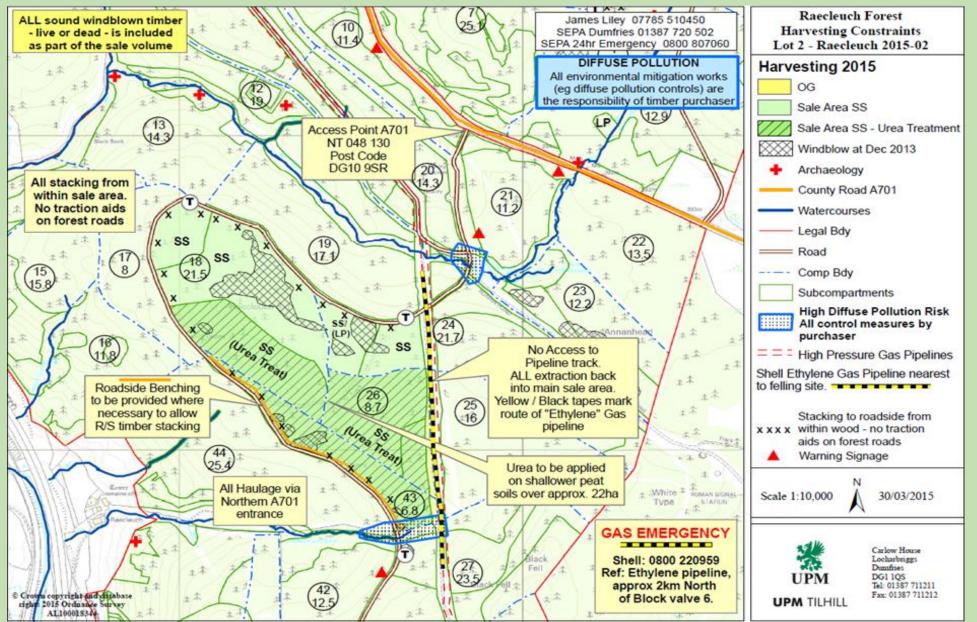
Processor - anding Loader Particles Carlo 100,0046
 Processor - anding Loader Particles (Loader Particles (Loader Particles (Loader Particles Carlo))
 Activation - anding (Loader Particles Carlo)
 Activation - anding (Loader Particles Carlo)
 Activation - and the Carlo activation - and the Activation - Activatio - Activatio - Activation - Activation - Activation - Activation













Site risk assessment Guidance Note Tilhill **Diffuse Pollution and Risk Assessment** Providing guidance for Forestry and Harvesting Managers on diffuse pollution and completing on assessment to determine the vulnerability of a site and contribute to the process of planning for effective control measures. What is Diffuse Pollution? What is a Risk Assessment? individually minor second of pollution, but callectively A process to asses the winerability of different sites and significant scress o cotoment; it is a nexit of land contribute towards more effective control measures. Site assessed as medium or high risk will induce as the degree use estivities and is heavily influenced by sainfall. For our operations this means the release of sediment, of planning, selection of techniques and control measures natrients, periodes and all to the voter environment required to minimize the risk of diffuse pollution and thus either individually or a combination of horvesting, protect the conferences. drainage, ground preparation, read construction or What is our aim? finber hostope. To reduce overall surface voter run-oil, erosion and downstream policies exercicited with the site on a Identification of potential diffuse pollution risks should form part of the forest wealt of horvesting, choirage, ground preparation and netading operations. In so doing, to prevent planning process. environmental damage, protect us from proceeding, froncial cast and reputational damage. Think of diffuse pollution in terms of the Source-Pathway-Receptor Model WHEN does diffuse pollution happen? Fuel Oils Sectionant from soil disturbance SOURCE on ground prep & horesting sites, road construction Machine Movements PATHWAY Old drains/prips Roads, Tracks and Slopes Historic drains, if connecting Water Environment RECEPTOR to votercourses Sites and executed admittes (the SOUTCA) are linked to potential sensitive Recognors through identified Pathways (lenote, mechine tracks, drains, watercourses). CARSON I



Pre Commencement

							100
				Ø	Tilhill		
	Harves						
Pre-Co	mmencement	t Meeting	Check	ist			
Contract No.	Lo	ration					
Proposed Start Dete:	Ea	timeted Cor	rpiation D	latu:			
Contact	Print Name		Telepho	re	Present1 Yeshia	1	
Stompohers Alterated							54
Korwesting Contractor or Representative							
(Conjudicity Effective) Lancowner of Wagescentative							
Remaining Alimeter Site Sates Conciliater							
Haufage Consider							
(Triquited) Other							
Otler							
HARVESTING OPERATIONS		0		Required			
PLANT & COUPMONT:		Connens	a i Action	nequired			
What equipment is being brought onto she?							
protectioning form of contract, my mean							
brought onto site and not identified at provide to include to include the <u>1,000</u> Nonegary	e-commencement		original of the	and a second second	CREWY		
Are plant and equipment eccess routes into and agreed?	the formed discussed						
Any special requirements for movement of p	frant and apply hand						
on and of the site? E.g. Height of bats is height of power lines	on access route.					14 10	. <u>.</u> .
TREES TO BE FOLLED / REMOVED:					1.00	111	120
 Are these deply therefore? Confirm that legs fieling boundaries are matching. 	clearly named or	ž.		1.1			
identifiable? 5. Content that the Contection is leaved with	n tering libered &	5.			1.6 5-		問題
map or equivalent. 4. Heating potter one poin agreest		4				212.12	
Are there any restrictions on the timing of he	beyour ed of eas			And and	K.B.C.	竹花	. 12
1. Is the telling loanse in prace? (precifier	(99)	1. 1.		12.13		15,001	14.62
2. Is the Power's Woodbard FEO/PEFC Ca	strieo?	2			ACCESSION OF THE	1111	a col
\$7601 VERS // DONTRACTOR'S INSTRUCTOR CROCK	(30)				Sec. 1		no.
 Is the CRC completed shift digrest proof 	ie work starting?	1. YE	0413	-	T. ANT &	ana -	1-3
Propriet sequence of work jury from the Did was written, if you process an		2			CONTRACTOR OF	10000	1.00-
STADING OF TIME 51				2X	A P	H.	
Are areas for elaciting of limber idealified an	a spread			1 4	14 A	# 4	- नार
					12 . Sec.	10 E	
				1	1.4	1 - I	-
				SUCT.	1		
				N	11 - L		

CLEAR DOUMDARY MARJONG EXAMPLES (Doe of paint and tape)




Soundary marking at 25% yard, Bond, frequency of modiling acryse are able to en at least two of the last marked terror



Spray Paint used to mark the boundaries.

& Spray Paint





35

42

25

ALBOORDAY

Shell: 0800 220959 Ref: Ethylene pipeline,

approx 2km North

of Block valve 6.

THE OLIVER THE OLIVER

FORESTRY See CONTINUES



Commencement & monitoring

- 1. Method / Procedure / Organisation & Documentation
- 2. Safe Working Practices
- 3. Use of PPE
- 4. Tools and equipment
- 5. Protected species
- 6. Biosecurity, designated & protect
- 7. Diffuse pollution prevention
- 8. Waste (planting bags / grease car
- 9.Work to specification & quality (s


Al open

Tere Die start Shift star Shift star Shift star Untereto

Average Average Average All Soc

appropriate contractor

on ease d	ected carthic (selec Volume type	iges ting	an		No.
report	Start date	E	nd date		
date and here	PALES TRE	11	1.21-	E .	
t date and time	25/07/2017 17:48:12	Tatalmanar		2003 pcs	29
COUP OF OP OPT	13 days 20:51 37	Total number Total nature	of logs	8761 pen	
-	THE REPORT OF ALL AND A	Statements and the statement of the	LCSON per Sear	1019 87 ml	
1	0.0%	Dirm-per hos		ST 28 per	
ay .	0.0%	Anerage BHD		279 mm	
Consumption.	1290:01	The second			
Tail consumption	1.15 //m/				
*ad-consumption	1.18.00/ +				
	Diexes	ine/////		Con North	
cias	+ 2907	1095 11	0.28	100	
	Logs	nr	uning	*	
ortments	+ fi761	1009.67	255.00	50	
		10014		First	





Site hand over & restoration





Restocking





Summary

- Highest risk activity Always check competencies before work commences & record it has been done.
- Ensure maps (site hazards & sensitivities) are current & clear
- Pre commencement meeting & record– Essential for all harvesting.
 - Ensure the right people are present It is a record of a meeting.
 - Complete fully and accurately.
- Site Diary records ensure enough detail based on site, contractor & works
 - Discussions with operators/ contractors.
 - **Specific** to what is happening at time.



Years to create, seconds to destroy





FC engagement on inspection (FC regulatory control) of Restocking





OSA support / guidance

Forestry Commission

Sustainable Forest Management

Operational Site Assessment Guide

1 Introduction

This is a short guide to the <u>Operational Site Assessment (OSA) template</u> that is located on the <u>Woodland Planning Grant pages</u> of the Forestry Commission internet site.

2 What is an OSA?

An OSA is a simple check list that may be used when planning forest operations such as harvesting or civil engineering work. It is designed to remind the person planning the operation to think about any aspect of the work that could cause a problem – either to the people directly involved in the operation; to third parties such as members of the public, neighbours etc; to wildlife on or adjacent to the site; or to the owner who ultimately is legally responsible for operations that occur on their land.

The OSA relates to the site where the work will take place and should be completed in association with a site visit and be accompanied by a map(s) of the work area. It can also subsequently be used as a working document, given to operators working on site to inform their working practices.

3 When should I complete an OSA?

Ideally the OSA is there to remind you of any operational problems that need to be addressed **before** you start work. You need to leave enough time to put in place any mitigation procedures. However many of the elements covered in the OSA are transitory so it should be completed as near to the date of operations as possible. In particular wildlife can come and go so if you complete the OSA months in advance of operations you may miss protected species that subsequently move in to the area.

It is important that you relate any issues to an accurate map(s) so all parties are quite clear what area is involved. A clear and accurate map can be far more useful than pages of text.

4 How do I complete an OSA?

Look at each element on the OSA and decide whether it is present on site. Some information you can find from your own records and the web such as site designations, determining whether it is an ancient woodland site or whether it is a Site of Special

OSA Guide v1.0 Sept 2013

Page 1 of 2

Operational Site Assessment

Complete immediately prior to operations.

Please include detailon a Site Feature	Present Y/N	Possible impact of operations	Measures taken (eg time of year, revised extraction route etc)
Watercourses/Drains			
Mires/Ponds/Wetlands			
Overhead Powerline			
Underground Pipelines			
Easements/Wayleaves			
Quarries/Mine Shafts			
Bridges/Culverts			
Roads			
Other Adverse Terrain / Soil			
Fence Lines			
Access Gates			
Third Party Access			
Public Rights of Way			
Other (Specify)*			
Designation	Present Y/N	Possible Impact of operations	Measures taken (eg time of year, revised extraction route etc)
ASNW			
PAWS			
SPA/SAC			
SSSI			
LNR			
SAM or archaeological feature			
CROW			
Other (Specify)*			
Where consent is required to w	ork on a des	ignation (e.g. SSSI, SAM) has it been obt	ained? Yes No
Conservation Interest Feature	Present Y/N	Possible impact of operations	Measures taken (eg time of year, revised extraction route etc)
Badger Setts			
Raptor Nesting Areas			
Nesting birds			
European Protected Species			
(consider species individually) Mires or Ponds			
Watercourses			
Gill woodland			
Environmental Corridor			
Veteran Trees			
Deadwood			
Deadwood Rare Plants			

Comment and notes. (Date of survey, method etc).

